Boracay Island: State of Land Resources and Land-Sea-Human Interactions


Guillermo Q. Tabios III
Institute of Civil Engineering &
National Hydraulic Research Center, UP Diliman
and
National Academy of Science and Technology

NAST Rountable and Policy Direction Discussions on Rehabilitation of Boracay Island and Management of Coastal Environmental Problems Jen Hotel, Manila April 23, 2018

Outline of Presentation

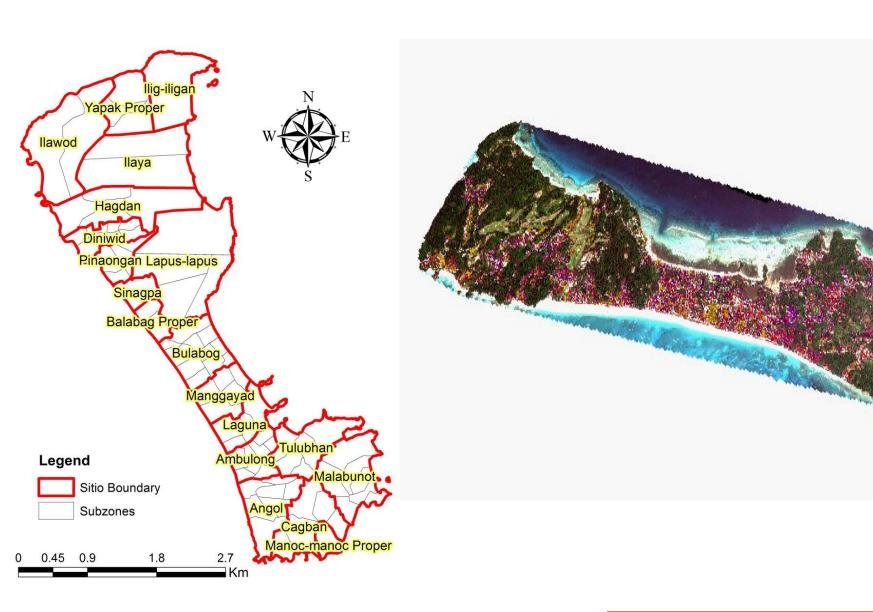
- Boracay Island Sitios and Barangays
- Boracay's Role in Tourism Industry
- Land-Sea-Human Interactions
- Role of Coral Reef
- Land Cover/Use
- Wastewater Management
- Waste Loadings
- Land Use Allocation
- Policy Issues and Questions

Most of materials in this talk were taken from the slides of Tamoling et al (2014) and Iwai et al (2014).





Boracay Island Sitios and Barangays



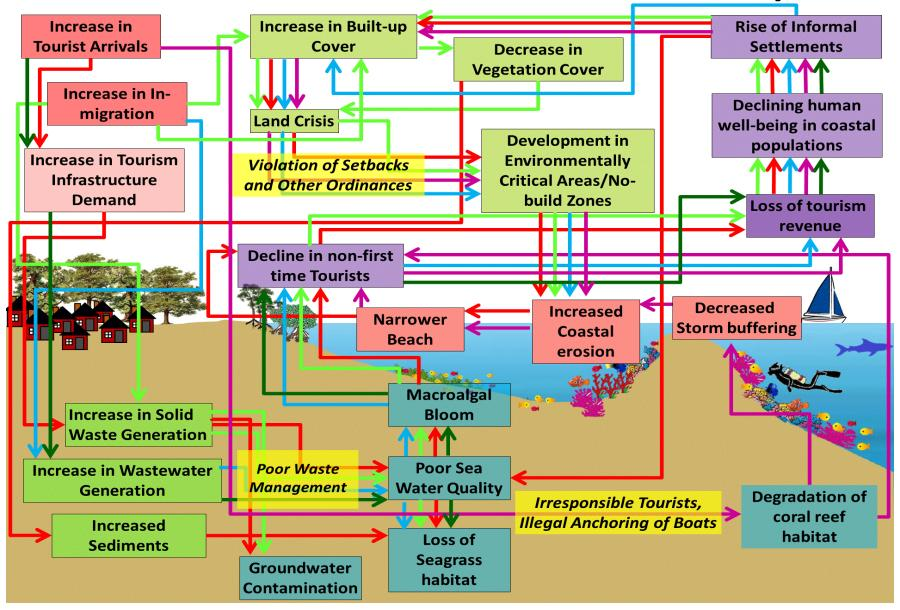
Figures from Tomoling et al (2014)

Boracay's Role in PHL's Tourism Industry

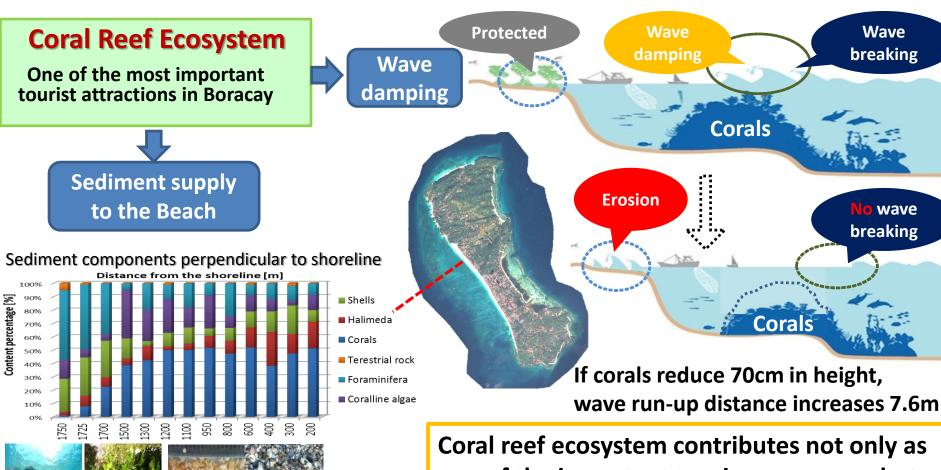


In 2013, out of 48.68 M tourist arrivals (domestic and foreign), 1.36M went to Boracay or about 2.55% of the total. However, out of total tourist receipts of 186.15B pesos, Boracay's share is 13.5% or about 25.07B pesos are receipts. In 2017 about 2 M tourist arrivals and 1st quarter of 2018 about 340,000.

Land-Sea-Human Interactions: The Case of Boracay Island



Role of Coral Reef in Boracay Island



Terrestrial rocks are very few

Halimeda

Corals

 Coral and Halimeda are the main components of the white beach sediment

Foraminifera

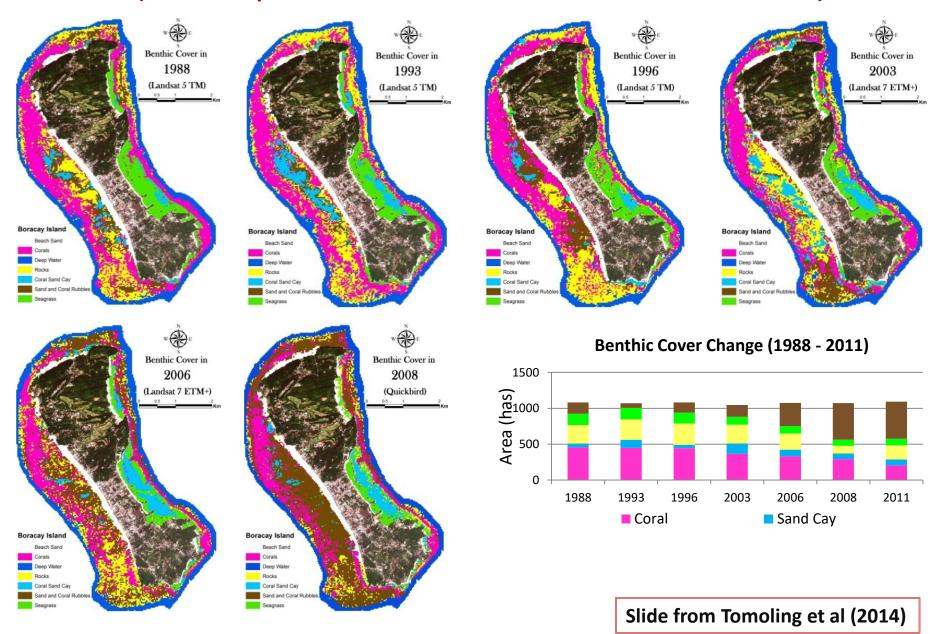
Shells

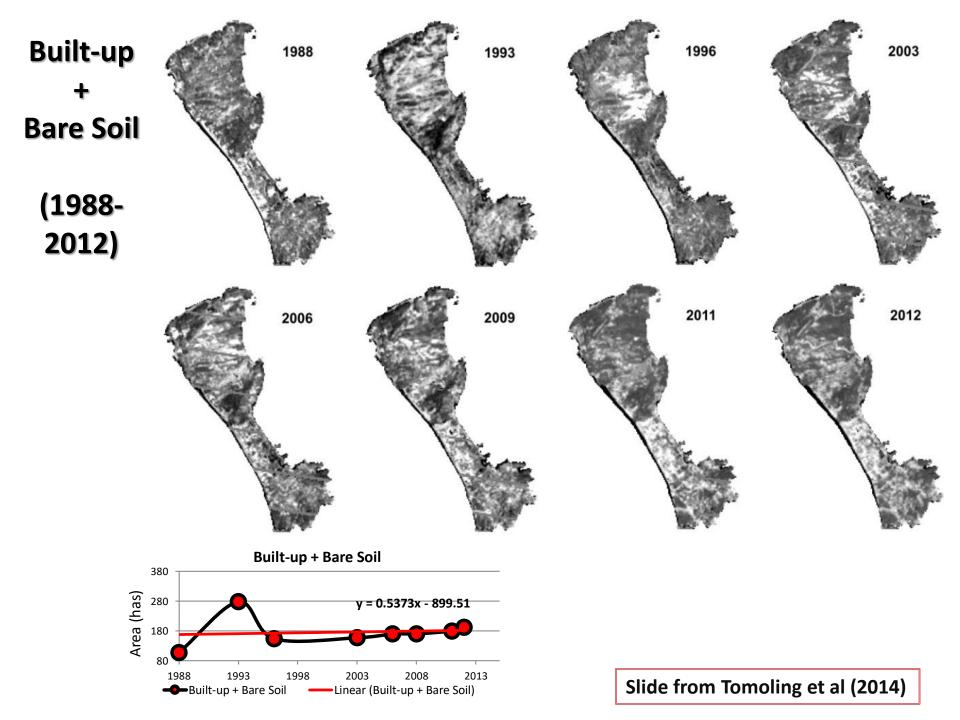
Coral reef ecosystem contributes not only as one of the important tourism resources but also to white beach preservation through its functions of sediment supply and protection from the rough waves

Slide from Iwai et al (2014)

Land Cover and Benthic Cover Change from 1988 to 2008 (Satellite Imagery)

(Corals occupied 454.77 ha in 1988 and reduced to 204.75 ha in 2011)







─Vegetation

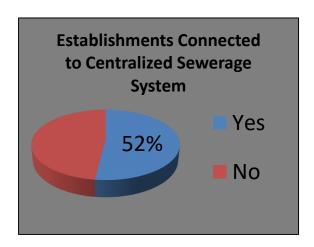
Linear (Vegetation)

Boracay Island's Wastewater Management

14% of the households have no septic tanks. Most of the wastewater coming from houses without septic system goes directly to the ground.

Wastewater Drainage for Households without Septic Tanks						
Toilet		Kitchen		Shower		
Public	Directly	Public	Directly	Public	Directly	
drainage	to the	drainage	to the	drainage	to the	
	ground		ground		ground	
45%	55%	28%	72%	30%	70%	

46.3% of the residents without septic systems do not know where the wastewater that goes to the public drainage/canals ends up.



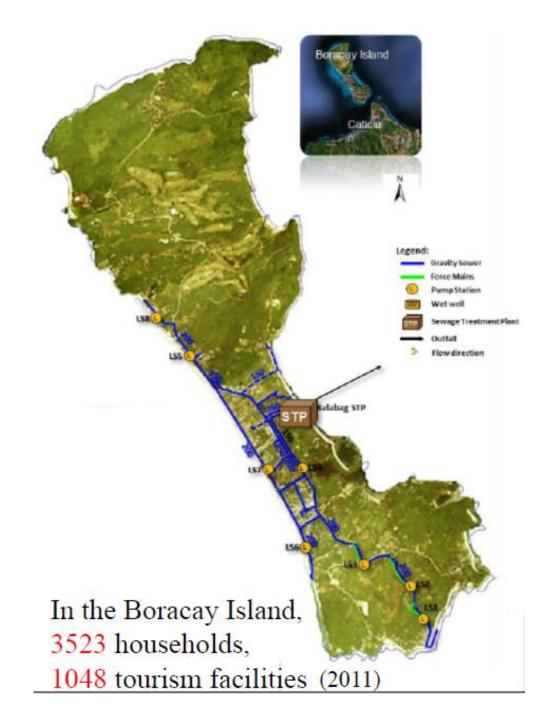
Less than 50% of daily water supply is treated by BIWC

Direct wastewater discharge from houses and establishments to public canals ends up in the sea through the three marine outfalls or storm drains located in Bulabog Beach.



Boracay Island
Sewerage
Treatment Plant
and Sewage
Connection
Status

In 2011 survey, BIWC treats 4.8 MLD sewage water corresponding to 40% of total water used. The remaining 60% of water used (i.e., wasterwater) may have been directly discharged into the sea.



Figures taken from Iwai et al (2014)

Nitrate (NO3) Loading (Based on 1.3 Tourist Arrivals)

Relatively Higher N03
Loading in the
Northernmost and
Southern most
portion of White
Beach

Higher NO3 plume
concentration in
BarangaysYapak &
Balabag
The entire
Barangay Yapak
is not yet
covered by
BIWC sewer
network.

Highest NO3
Loading
observed in
Bulabog Beach

Wastewater management in Bulabog needs the greatest attention among all the beaches around the island

Legend

Plume_Calib22

High : 204.538

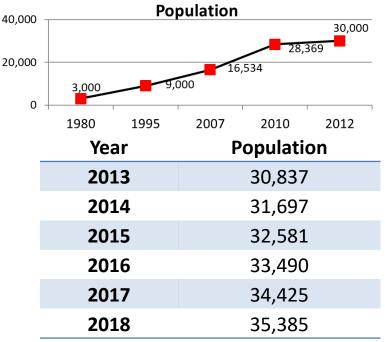
Low: 1.00048e-006

NO3 Load (mg/d)



Land Needed for Urban Expansion/Tourism Development

Boracay's Population



FAO Urban Land Distribution Formula

Hubere Level Hee	Hectares (for every 1000
Urban Land Use	population)
Residential	6
Industrial	1.5
Commercial	0.5
Administrative	0.5
Educational	0.6
Health	0.2
Open Space	3
Total	12.3

From Boracay Island's 2008 CLUP, the Land Allocated for Urban Expansion/Tourism Development is 248.39 hectares out of the island's total area of 1032 hectares.

From FAO's formula, with the 2018 projected 35,385, the total urban land required is about 435 hectares (from 35.385 x 12.3).

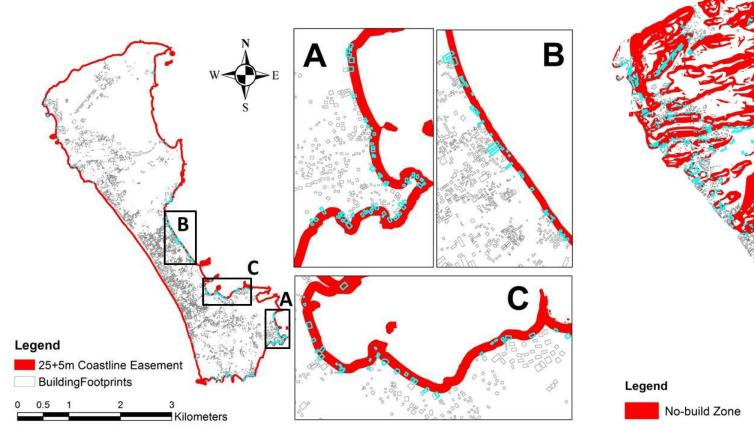
Should Boracay Island modify its urban land allocation?
How to account for tourist arrivals especially that the target is almost doubled now from 1.36 to 2M?

Issue of Agrarian Reform Land to Farmers

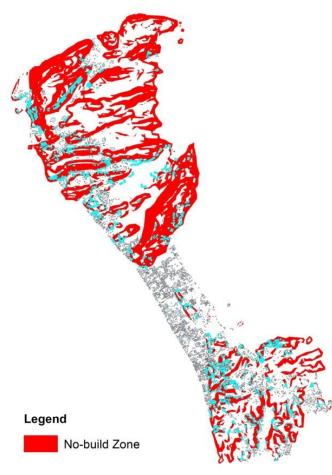
- Pres. Marcos' Proclamation No. 1801 declaring Boracay and other areas as tourist spots and marine zone
- Pres. Arroyo's Proclamation No. 1064 classified land 400 ha protected forest land and 600 ha alienable and disposable agricultural land
- Possible land to be placed under DAR: (total of 170 ha)
 - 102 ha in Manoc-Manoc
 - 32 ha in Balabag
 - 36 ha in Yapak



25+5 M Coastline Buffer Zone Encroachment Ordinance (Implemented in January 2014)



25+5 M Coastline Buffer Zones



No-build zones

Policy Issues and Questions

- Need to reassess land use allocation considering the interplay of tourism, land-sea ecological integrity, agriculture and island living and livehood.
- Solid waste and wastewater management in terms of septage, sewerage and stormwater drainage.
- Governance structure as far as enforcement of laws and regulation (e.g., buffer zone and sewege disposal) as well as business permits
- Coastal erosion management and coral reef management.
- Management of land and water to coastal zone and near shore as land-to-sea continuum.
- Finally, questions on upcoming 6-month closure:
 Objectives, timelines, spatial extent, efforts and ability of
 socio-ecological system of Boracay Island to
 recover/rehabilitate.